

Purpose of this Meeting:

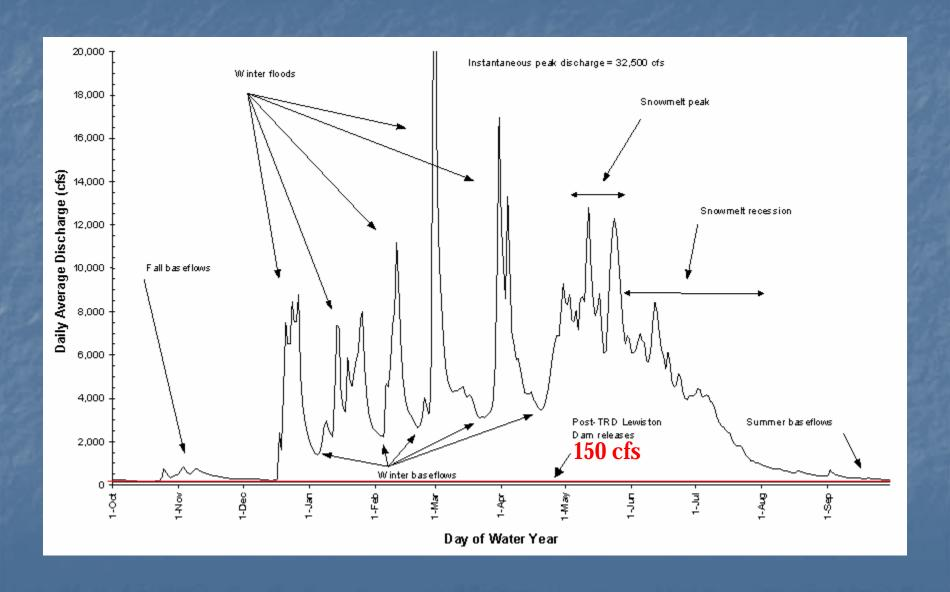
- To solicit your comments in identifying the range of alternatives, mitigation measures, and significant effects that are important to address in the Lewiston-Dark Gulch Rehabilitation Project EA/EIR We'll Discuss...
 - Background and Role of the TRRP
 - Purpose and Need of Project
 - Environmental Compliance
 - Project Description
 - Public Comments

Pre-Dam Trinity River



Trinity River near Lewiston (RM 112.0) circa 1960, prior to the construction of Trinity and Lewiston Dams. Note alternate bar sequences and extensive floodplain.

Trinity River Hydrograph - Historic Features

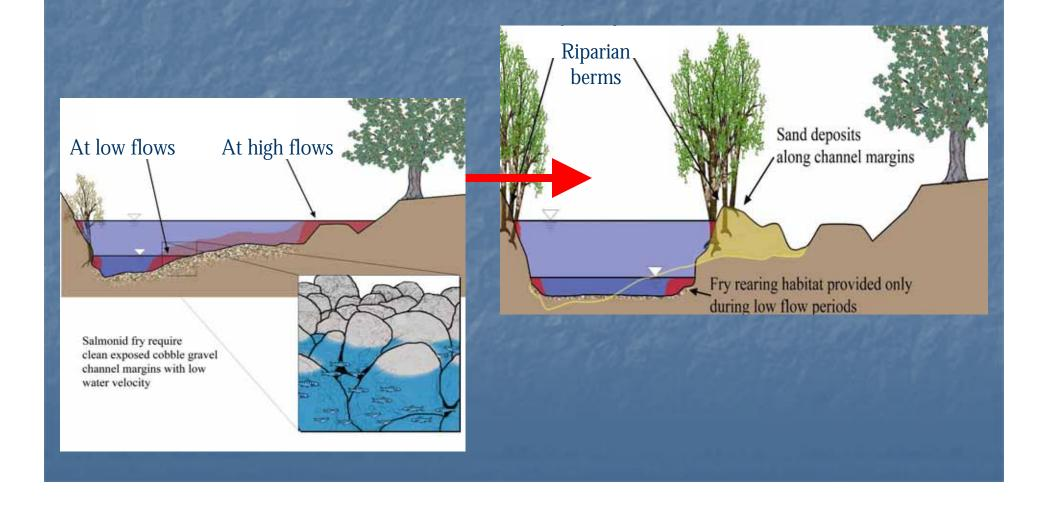


"The Problem" Limited Salmon Rearing Habitat



Confined channel near Douglas City

Effects of Trinity and Lewiston Dams on channel morphology and fish habitat



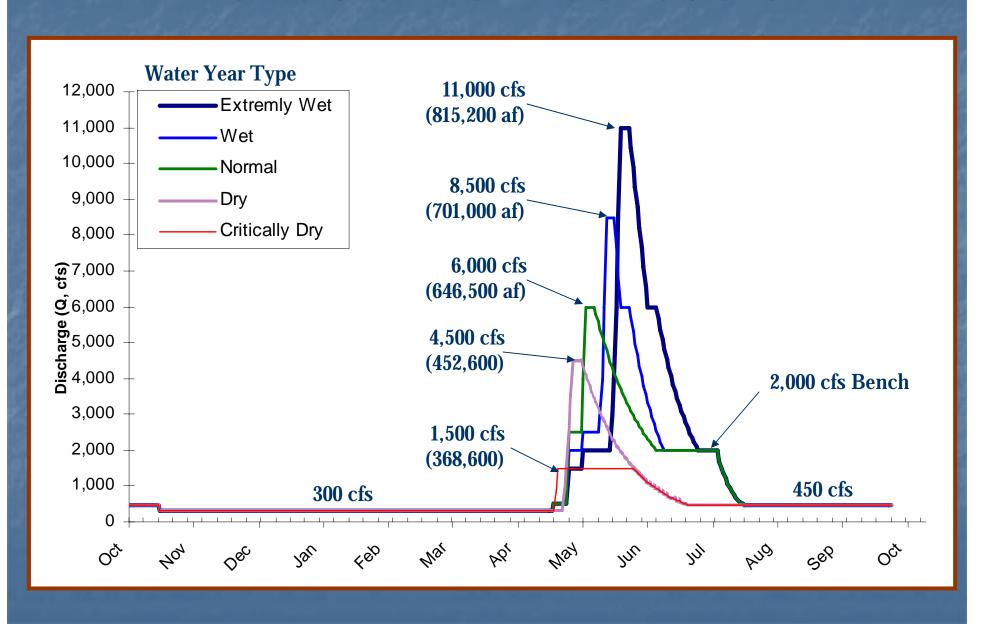
Trinity River Record of Decision (ROD)



Selected the Preferred Alternative of the Trinity River EIS/EIR as the recommended action to restore the Trinity River

- Increased In-stream Flows
- Physical Channel Rehabilitation
- Sediment Management
- Watershed Restoration
- Flood Plain Modifications
- Adaptive Management

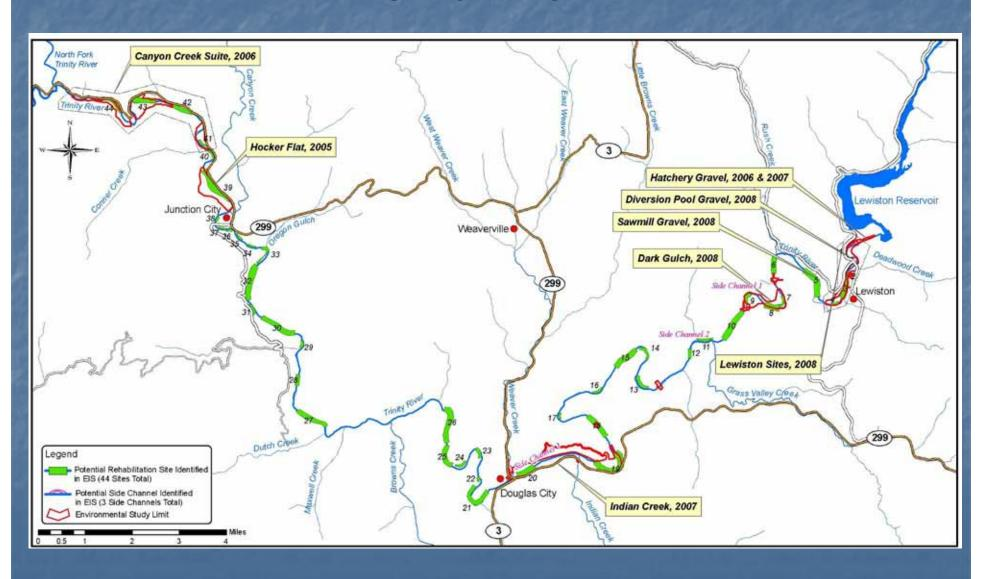
Variable Flow Schedule



Key Concepts of the Flow Study and ROD

- Managed high-flow releases (up to 11,000 cfs)
 - Removal of berms & vegetation (47 sites)
 - + Gravel introductions (up to 60,000 yd³)
 - Fine sediment control (tributaries)
- ______
 - > Restored fluvial processes (rescale)
 - ➤ New channel form (40 river miles)
 - ➤ More rearing habitat (3-4x)
 - = Increased salmonid production (2x)

Bank Rehabilitation Sites: Overview



Lewiston-Dark Gulch Channel Rehabilitation Project

Purpose and Need:

"To increase juvenile salmonid rearing habitat on the mainstem Trinity River"

Environmental Compliance

- National Environmental Policy Act (NEPA)
 - Requires analysis and disclosure of environmental effects
- California Environmental Quality Act (CEQA)
 - State equivalent to NEPA
 - Requires reducing environmental effects

Both minimize environmental effects via public participation and documentation

NEPA: Federal

Lead = Federal Agency with primary responsibility for preparing an Environmental Document

U.S. Bureau of Reclamation (Trinity River Restoration Program)

 Cooperating Agency = jurisdiction by law or special expertise U.S. Bureau of Land Management U.S. Forest Service

CEQA: State

- Lead = State Agency with primary project responsibility Trinity County Resource Conservation District
- Responsible Agencies
- Trustee Agencies











Environmental Assessment/ Environmental Impact Report

- Purpose and Need
- Description of Alternatives
- Environmental Impact Analysis

INDIAN CREEK REHABILITATION SITE: TRINITY RIVER MILE 93.7 TO 96.5

FONSI—Environmental Assessment Final Environmental Impact Report



Project Applicant and Federal Lead Agency for NEPA

Trinity River Restoration Program U.S. Department of the Interior Bureau of Reclamation





Federal Cooperating Agency for NEPA U.S. Department of Interior Bureau of Land Management



California Lead Agency for CEQA

Trinity County Planning Department, Natural Resources Division



Applicant's Consultant North State Resources





Environmental Documents SCHEDULE:

- 1) Notice of Preparation for 30 days Scoping May 1 through May 31, 2007
- 2) Public Draft EA/EIR 45 day review period September 14, 2007
- 3) Final EA/EIR with responses to comments

 December 2007
- 4) Certify EIR & Finding of No Significant Impact –

December 2007

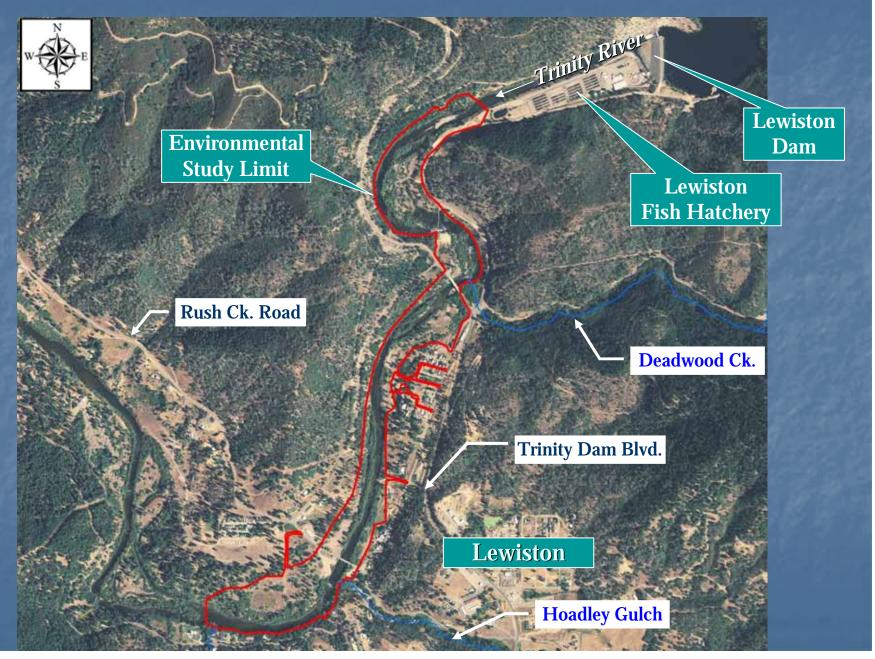
5) Notice of Determination & Decision Record

RCD Involvement:

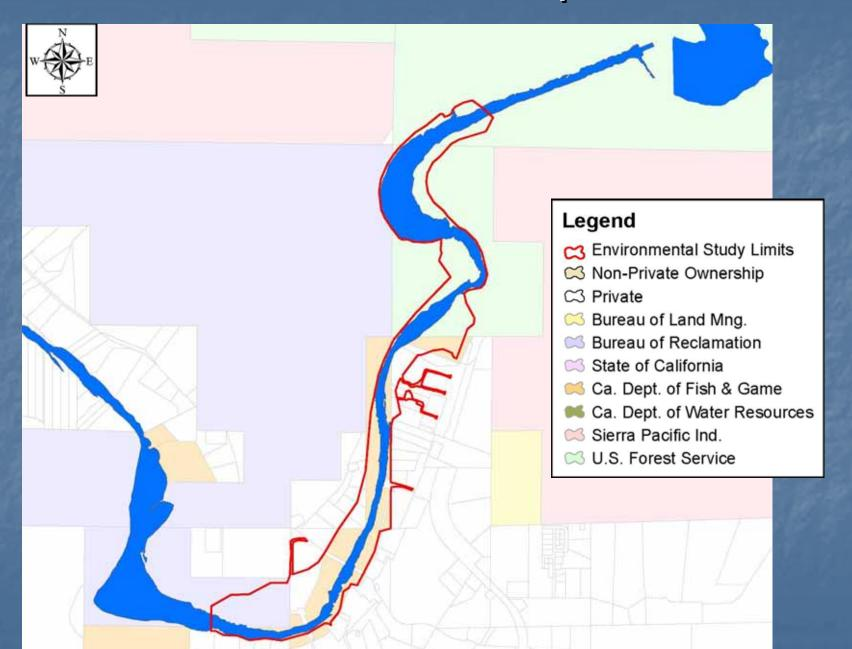
RCD involvement (CEQA Lead):

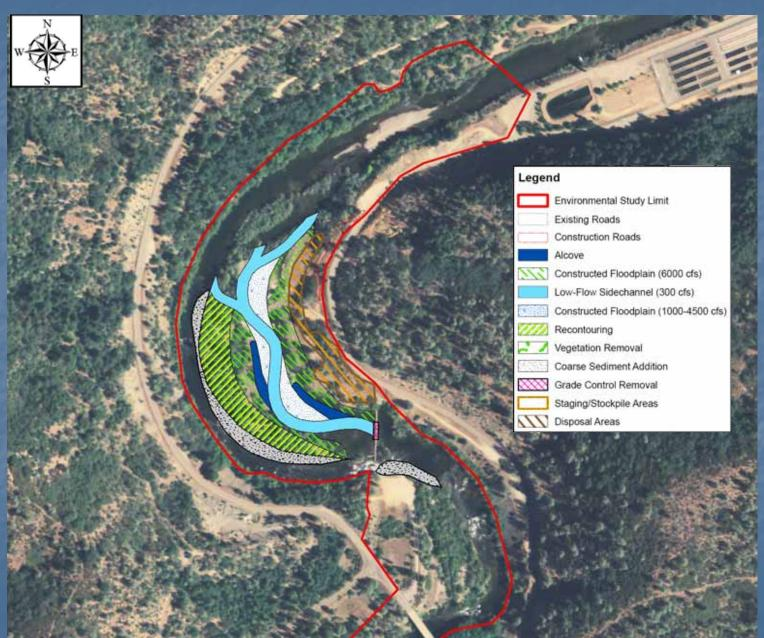
- Will acquire state "only" permit -
 - Department of Fish & Game (DFG) 1602
 Streambed Alteration Agreement Only private and State entities hold this permit.
 Federal agents are exempt; and
- Recipient of Project Grant Funding
 - The DFG's Fisheries Restoration Grant Program awarded the RCD \$575,000 to assist in Environmental Compliance and implementation of this Project.

Project Location

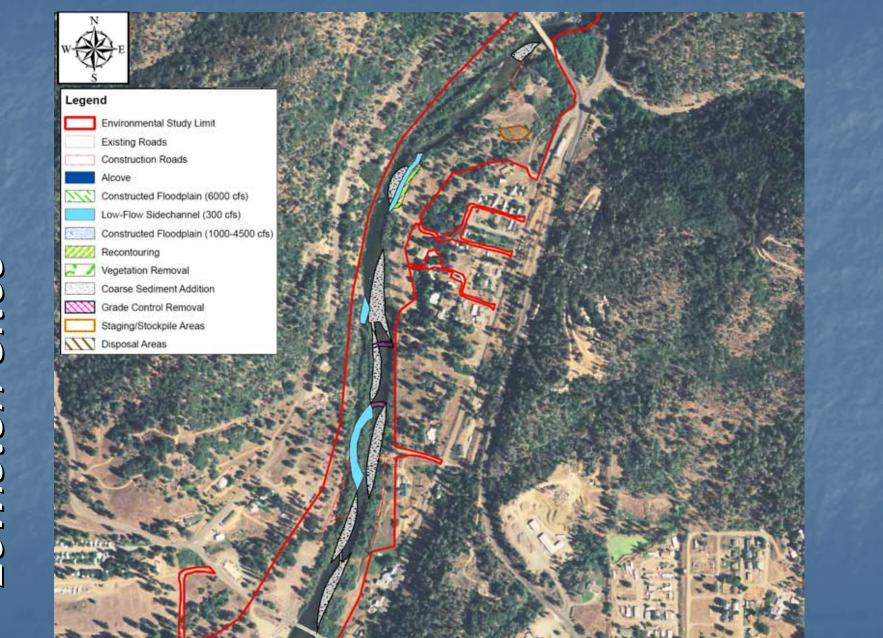


Area Ownership



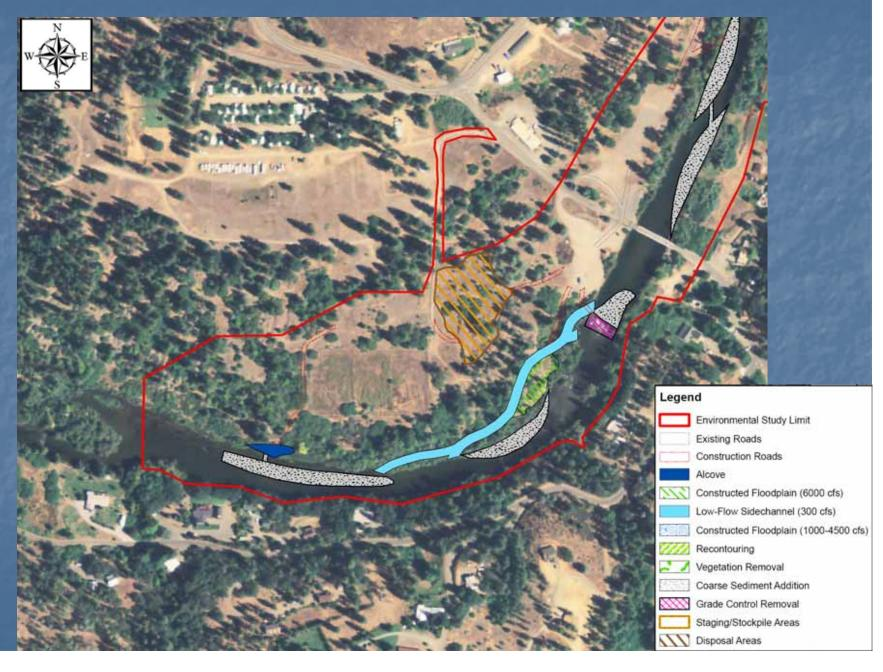


Lewiston Sites



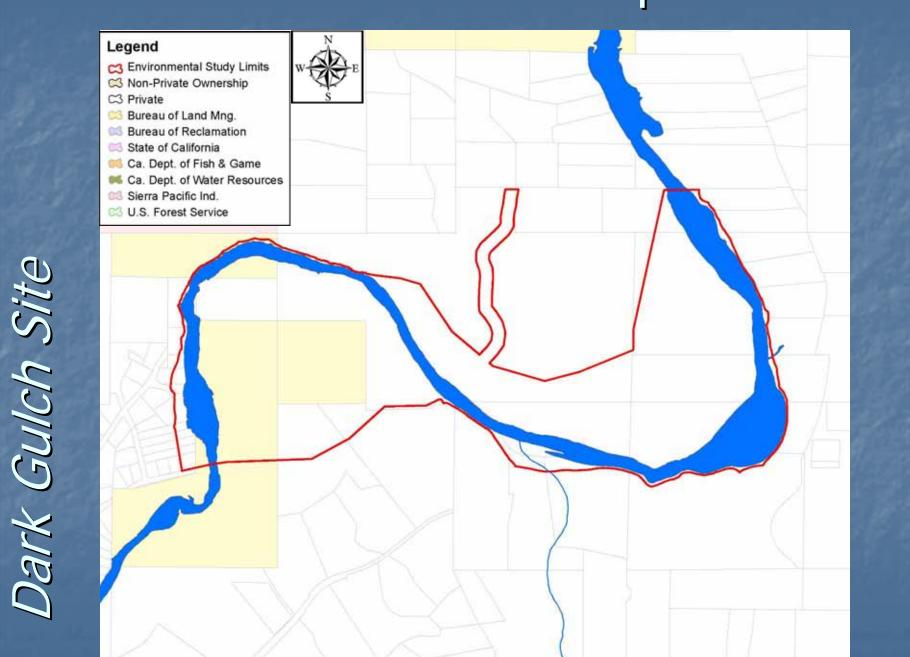
Lewiston Sites

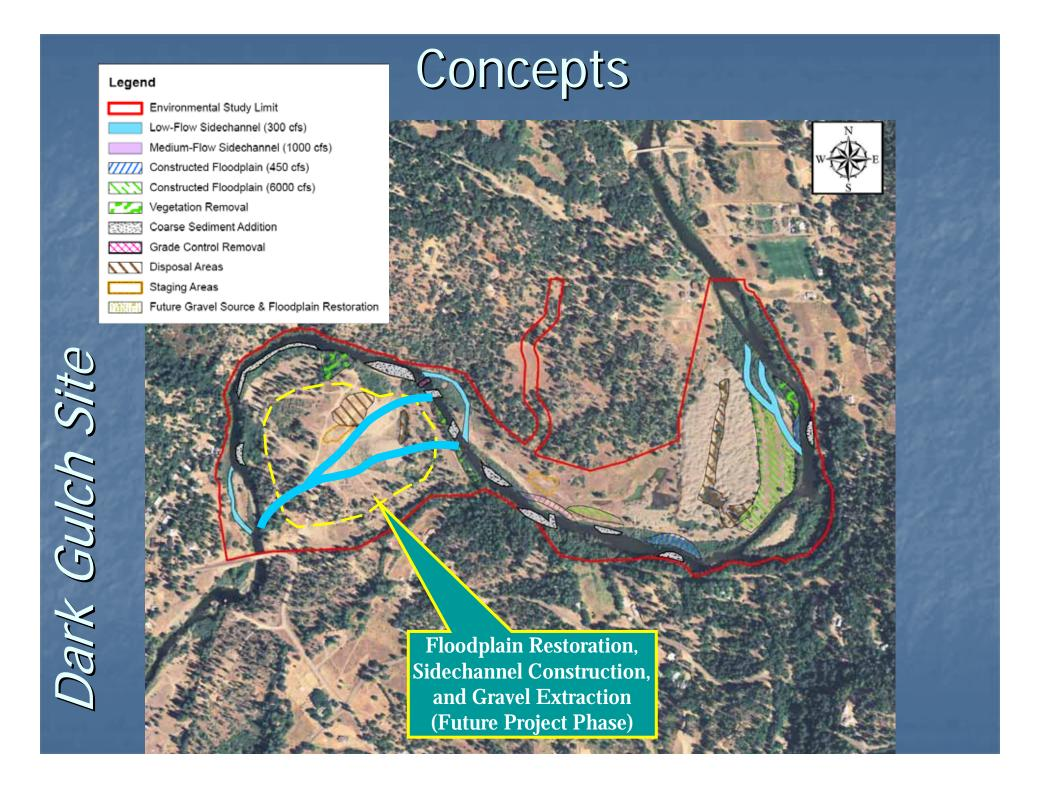
Concepts-Hoadley Gulch Site



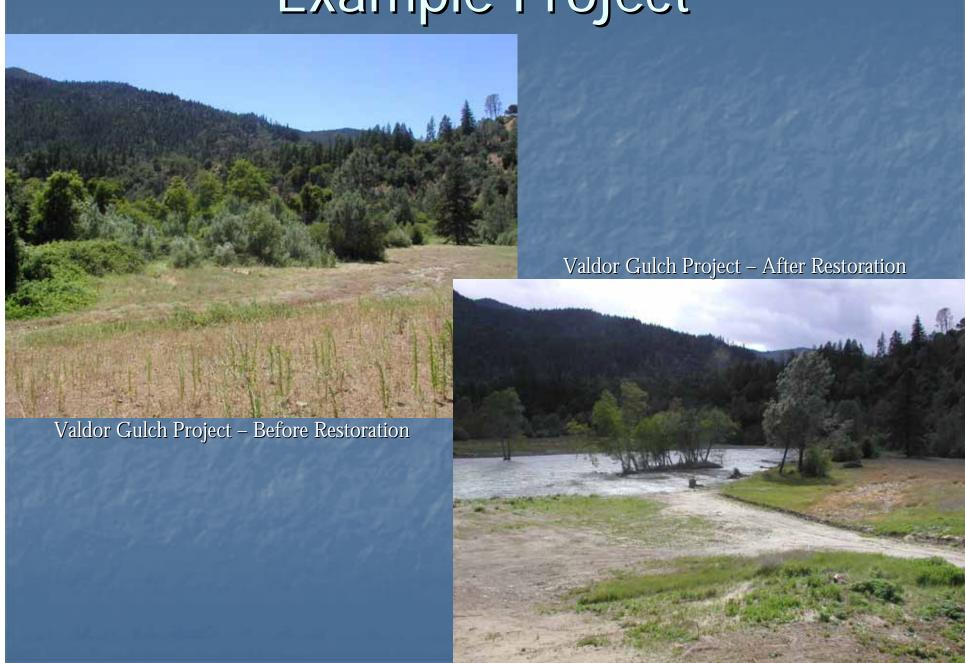
Project Location Environmental **Study Limit Bucktail River** Access Dark Gulch Site Trinity River **Lewiston Road** Browns Mtn. Road Dark Gulch

Area Ownership









Realty Actions

- Prior to Construction Contract Award
- Realty Agreements:
 - Between Bureau of Reclamation and individual landowners
 - Specifies exactly what the proposed work entails, and project timeline
 - Payment for <u>temporary</u> use of land No changes to property deed
 - Hold Harmless clause

Schedule

- Public Meeting
- Final EA/EIR
- Complete Landowner Realty Agreements
- Award Construction Contract
- Begin Construction
- Complete Construction & Revegetation

May 15, 2007

December 2007

December 2007

February 2008

March 2008

December 2008

Questions or Comments?

- For More Info...
 - Contact us!
 - Mark Dowdle & Alex Cousins (TCRCD)
 - Phone: 530-623-6004
 - E-Mail: <u>acousins@tcrcd.net</u>
 - Brandt Gutermuth, Environmental Specialist (TRRP)
 - Phone: 530-623-1806
 - E-Mail: <u>bgutermuth@mp.usbr.gov</u>
 - Joe Riess, Project Manager (TRRP)
 - Phone: 530-623-1811
 - E-Mail: <u>iriess@mp.usbr.gov</u>
 - Visit our webpage at <u>www.trrp.net</u>
 - Drop in to the TRRP office, next to Tops in Weaverville